Dynamics of Dharla River in Bangladesh Relation to Sinuosity and Braiding: GIS-RS Based Spatial Investigation

Al Mamun, Mohoua Sobnam

(Department of Geography and Environmental Science, Begum Rokeya University, Rangpur, Bangladesh)

Abstract: Channel pattern usually varies from place to place on different type landforms, climatic condition, and environment, relates to the plan view of a reach or entire river indicating sinuous, meandering, braided, and straight channels. As a floodplain riverine country most of the rivers are vibrant and Bangladesh experiences frequent hydrologic and geomorphologic events. Present study intends to analyze the dynamics of Dharla river channel in Bangladesh over time (1978-2018) through channel sinuosity ratio and braided index. Life and livelihood of people specially in the northern region of Bangladesh are largely reliant on this river and its' characteristics. Here satellite imageries, collected from earth explorer United States Geological survey (USGS), used to interpret, and delineate morphological variables. Different parameters such as, channel straight-line length or distance; parallel distance of river, valley length, bar formation, deposition for each year have measured from satellite images through geo-spatial techniques and GIS, remote sensing tools (ArcGIS 10. 5 and ERDAS Imagine 2010) to evaluate a channel, classified into straight, sinuous, meandering and braided depending on the sinuosity and braiding nature. 1.42, 1.51,1.55, 1.45, 1.46 sinuosity ratio and 0.28, 0.31, 0.34, 0.37, 0.69 braiding indices in 1978, 1990, 2000, 2010 and 2018 respectively shows river flowing as more sinuous and braiding in nature than meander. However, the unpredictable physical characteristics of river can be justified with the amount of char lands and water surface. Where, 403.90 ha, 242.96 ha, 303.60 ha, 156.93 ha, 170.52 ha char lands and 1833.78 ha, 1571.32 ha, 1655.37 ha, 1390.51 ha, 1772.83 ha. water surface in the aforementioned years do not refer the sinuosity and braiding features of Dharla river. River is changing with time and through sequential geomorphic process such as erosion, bar formation and fluvial agents like running water and this analysis is crucial for the sustainable management and approaching development of the rivers, surrounding floodplain and riverine ecosystem in Bangladesh.

Key Word: Instability; Channel Pattern; River Flow; Sedimentation; Morphology

Date of Submission: 14-07-2021

Date of Acceptance: 30-07-2021

I. Introduction

The hydro-morphological characteristics of this river are very dynamic in nature¹. Geomorphological instability phenomenon or unstable landform means a dynamic fluvial system which is not in equilibrium with the natural environment and which tends to reach a balance by modifying itself². Rivers are highly sensitive to environmental conditions^{3,4} as well as, alluvial channels can respond or readjust at different rates with water, active tectonics, and human activities at a range of spatial and temporal scales^{5,6}. Evolving, mobile rivers, as opposed to quasistatic channelized flows, create the valley floors and surfaces upon which they flow at any moment in time. Any changes may result in channel instability to river form and pattern^{7,8,9,10,11,12,13,14}, necessarv to measure and monitor channel migration¹⁵. River is subjected to erosion and deposition, shifting along the reaches¹⁶ or lateral migration¹⁷ to reach the equilibrium condition. The hydrogeomorphic dynamics of river and other external factors directly distort its course from pervious path and measured by sinuosity index. Sinuous patterns traced by fluid flows are a ubiquitous feature of physical landscapes on Earth, and discussed as consequence of migration processes in meandering rivers. Sinuosity sometimes described as inherited from a preexisting morphology, which still does not explain where the inherited sinuosity came from¹⁸. The more direct path down the valley, which is by definition the sinuosity of the river¹⁹. River instability can detect from channel pattern which describe the plan-view of a river channel as seen from an air-plane²⁰ and the ratio of thalweg length to the air-line distance defined the degree of sinuosity of meandering rivers²¹. Some indexes of sinuosity formulated by scholars^{22,23,24,25,26,27,28} like Leopold and Wolman, 1957; Brice, 1964; Schumm, 1963; Mueller, 1968; Prasad, 1982; Friend and Sinha, 1993; Knighton, 1998. Geomorphologically straight stretches often occur in conjunction with or between bends or along braided reaches²⁹. In general, braiding intensity indices have been based on one of three characteristics: bar dimensions and frequency^{23,30,31} (Brice, 1964; Rust, 1978; Germanoski and Schumm, 1993); the number of channels in the network³² (Howard et al., 1970); and the total channel length in a given river length^{33,34,27} (Hong and Davies, 1979; Mosley, 1981; Friend and Sinha, 1993). Various studies have been carried out on some major rivers with remote sensing and GIS technique for detecting spatiotemporal changes^{35,36,37,38,39,40,41,42}. Riverbank erosion and channel shifting studied by various researchers in last few years^{43,44,45}. While very few studies noted here considered transboundary issues, flood analysis with some erosion and accretion issues regarding Dharla river in Bangladesh^{46,47,48,49}. Research related with the understanding of spatio-temporal channel pattern changing trend analysis by using sinuosity and Braiding index are not much frequent in the context of river basin in Bangladesh. Therefore, this study broadly aims to investigate the association of sinuosity with braiding index from 1978 to 2018 to identify the Dharla River channel pattern in, Bangladesh with geospatial techniques.

II. Material And Methods

Study Area: Bangladesh is one of the riverine countries in the world and more than seven percent of its lands are occupied by river systems (Hossain et al. 2008) where, Dharla River is one of the fifty-four transboundary rivers passed over from India to Bangladesh⁵⁰. This is a noteworthy river for the people of northern region in Bangladesh originates at the Brahmaputra River Basin. Bangladesh as a downstream riparian country experiences flow variation due to seasonal changes, barrage, dam, artificial canal in many transboundary rivers e.g., Teesta, Dharla⁵¹. In India Dharla is known as Jaldhaka River, originates from the Himalayan ranges and flows through Jalpaiguri and Cooch Behar districts of West Bengal. After enters towards Bangladesh as Dharla, a continues slow meandering channel through Lalmonirhat District and flows until discharges into the mighty Brahmaputra River near Kurigram District. Average and maximum depth is 12 feet (3.7m) and 39 feet (12m) respectively near Kurigram with 62 km length⁵². Entire course of Dharla River is located between 89°28'-89°44'E and 25°41'-26°0'N at the upper reach of Bangladesh (Figure 1) and 15 cross-sections (CS) have selected randomly to examine the impartial sequential changes of (Table 1). Dharla river becomes wide and turbulent during monsoon season but revels as braided in winter. River valley and basin is formed by active and noncalcareous grey sandy alluvial complex type soil⁵³. Deposition of silt form many small chars which turns visible in the time of low water level⁵⁴. Furthermore, erosion take serious turn through the reach and surrounding floodplain (20 km from left bank and 27 km from right Bank), flood in the confluence of Dharla River cause environmental, socio-economic and human lives damage⁴⁷.

Data and Methods: All the spatio-temporal analyses accomplished in this study are based on recent historic changes of the Dharla River using multi-temporal Landsat satellite images from 1978 to 2018 through Remote Sensing (RS) and Geographic Information System (GIS). In this study, georeferenced data from Multispectral Scanner System (MSS) for 1978, Thematic Mapper (TM) for 1990, 2000, 2010 and Operational Land Imager (OLI) and Thermal Infrared Sensor (TIRS) for 2018 were required for identifying the dynamics (Table 1). Based on availability, satellite images have acquired from United States Geological Survey (USGS) earth explorer⁵⁵ (http:// earthexplorer.usgs.gov/), only dry season images are considered. Herein, photogrammetric image processing has processed in ERDAS Imagine 2010 and radiometric correction is used to minimize radiometric differences. Besides, cloud free Landsat scenes enhanced by using histogram equalization algorithm and georeferenced to Bangladesh Transverse Mercator (BTM), an area specific standard UTM (Universal Transverse Mercator) projection.

Satellite	Sensor	Band	Path/ Row	Date of Acquisition	Spatial Resolution
Landsat	MSS	4, 5, 6, 7	138/42	December 25, 1978	60 m
Landsat	TM	1, 2, 3, 4, 5, 6, 7	138/42	December 16, 1990	30 m
Landsat	TM	1, 2, 3, 4, 5, 6, 7	138/42	December 27, 2000	30 m
Landsat	TM	1, 2, 3, 4, 5, 6, 7	138/42	December 23, 2010	30 m
Landsat	OLI & TIRS	1, 2, 3, 4, 5, 6, 7, 8, 9, 10, 11	138/42	December 13, 2018	30 m

Table 1: Properties of used Satellite Images

Generally, stream sinuosity indexes are usually resulting by dividing the length of a reach as measured along a channel by the length of a reach as measured along a valley²⁵. It is the ratio between actual path (observed length, OL) and the straight (expected length, EL) path of a stream²⁴. Incorporating Geographic Information System (GIS) and remote sensing with satellite images as a tool, the sinuosity and braiding index explained that deal with the pattern of streams and adjoining areas.

Equation for sinuosity ratio (Equation 1): Sinuosity = $\frac{\text{River Parallel Distance}}{\text{Straight-line Distance of River}}$

Equation for braiding index (Equation 2): $BI= 2\sum L_b/L_r$

Here, BI= Braided Index, L_b = Length of all the Char or Bar, L_r = Central Line between the banks of the channel Finally, images have been clipped by using area of interest (AOI). To maintain methodological consistency, manual onscreen digitization at same scale under similar zooming level (1:150,000) by using ArcGIS 10.5 software and its extensions have used to delineate channel boundaries, channel straight line length or distance; parallel distance of river, valley length and bars from each image rather than automated technique. Using overlay techniques; two temporally succeeding (1978-1990; 1990-2000; 2000-2010; 2010-2018) data are compared in order to calculate sinuosity ratio and braiding index over that epoch. Intersection points between bankline positions are computed to determine sinuosity, braiding, shifting direction etc. Time series remote sensing satellite imageries interpretation afford improved outcomes in channel geometry to assess changing tendencies. Quantitative data including sinuosity (Equation 1) and braiding (Equation 2) has extracted from secondary sources like satellite images. However, the entire summary has shown through tables as well as interpretation by maps and diagrams.

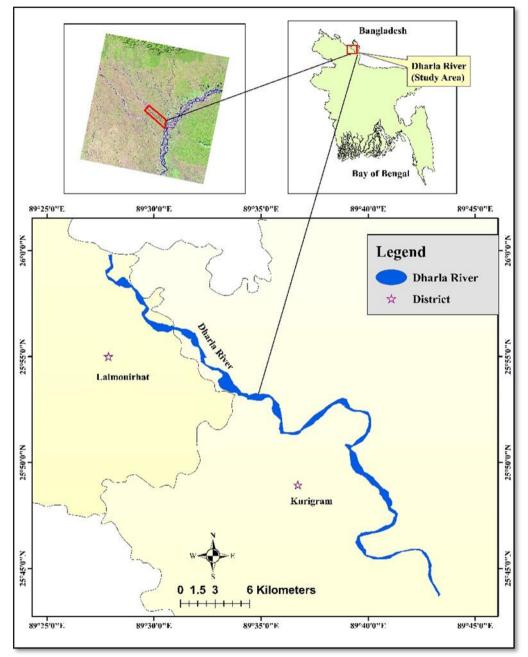


Figure 1: Location of Dharla River in Bangladesh

III. Result and Discussion

Sinuosity Ratio: Meandering is a natural geomorphic feature in river which results in gradual migration of the rivers course and erosion of the banks (Ayman and Ahmed, 2009). where meandering nature of the river deals with the Sinuosity (S) and sinuous is a plan-form between straight and meandering (Morisawa, 1985). In this study, Landsat Satellite imageries of 1978, 1990, 2000, 2010 and 2018 are examined (Equation 1) for extraction of morphological variables like, Sinuosity (SRI) expresses the present and predict future channel

pattern such as Straight channel. When SRI is less than 1.05 (SRI<1.05); sinuous channel, when SRI is between 1.05 and 1.5 (1.05 SRI<1.5) and meandering channel, when SRI is more than 1.5 (SRI>1.5) (Leopold and Wolman, 1960; Schumm, 1963; Yeasmin and Islam, 2011). However, Dharla river channel pattern classification in terms of Sinuosity Index is made based on the reference value of Sinuosity Ratio given by Morisawa (1985), where SRI<1.05 indicates Straight channel, SRI >1.05 point to Sinuous, SRI>1.30 specifies Braided, SRI>1.50 directs Meandering channel and finally, SRI>2.00 shows Anastomosing River.

Year Sinuosity		Туре	
1978	1.42	Sinuous and Braided	
1990	1.51	Meandering	
2000	1.55	Meandering	
2010	1.45	Sinuous and Braided	
2018	1.46	Sinuous and Braided	

Table 2: Variation of sinuosity from (1978-2018) in the Dharla River

Meandering and sinuosity study from the historical analysis of meander bends reveals the fact that pattern changing tendencies of the Dhalra river is dynamic and has fluctuated than the earlier times. During 1978 the river was flowing through sinuous and braided channel with 1.42 sinuosity rather than meandering channel. But after that period in 1990 and 2000, it started to meandering its course with 1.51 and 1.55 sinuosity respectively by creating meander necks/ cut offs. because in these periods, sinuosity index increased high and river bends sharply from its normal path. Sinuosity calculation for the entire segment of the Dharla river has recorded (Table 3) and it implies that the river is steadily losing its meander character and is transforming into a sinuous course later, in 2010 and 2018 sinuosity was 1.45 and 1.46 correspondingly with braided nature. Therefore, findings from the spatio-temporal analysis visibly indicating that Dharla river is mostly a sinuous braided type river in nature instead of meander nature, though the sinuosity values are relatively neighboring to the meander values.

Braided Index: The braiding index of the Dharla River have been increasing by planform changing (Table 3), which is the indication of erosion and accretion differences along the banks that caused morphometric changes. Channel sinuosity appears to increase with water and sediment discharge from straight to sinuous single channels, but then decreases towards the transition to braiding (Bridge, 2003). The Braiding index (BI) has studied here from 1978 to 2018, shows a continuous increasing trend from 0.28, 0.31, 0.34, 0.37 and to 0.69 in 1978, 1990, 2000, 2010 and 2018 respectively (Table 3) based on the equation (2). Result implies the increasing flow velocity in monsoon, high flash flood magnitude, thalweg shifting, high sedimentation, lateral migration and in river char or bar formation that is seasonally or lastingly in lower reaches.

Year	BI	Total Water Surface (ha)	Total Char (ha)
1978	0.28	1833.78	403.90
1990	0.31	1571.32	242.96
2000	0.34	1655.37	303.60
2010	0.37	1390.51	156.93
2018	0.69	1772.83	170.52

Table 2. Variation of Draidad Inday. Charland and Water Surface

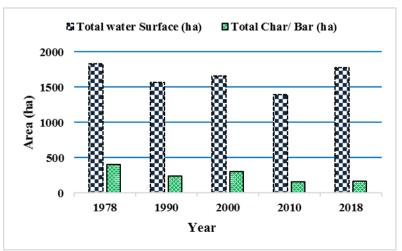


Figure 2: Variation of Char land and Water Surface

Findings signifies that the Dharla River becomes sinuous or meander to semi braided river in nature. Scattered and localized deposition islands formed in the middle or on the banks of the river supporting the aforementioned results (Table 3), the braiding index (BI) has been increased with the increase of number of islands. But unpredictably, the total area of the island or char and water surface area was not referring the continuous increasing like braiding index (Figure 2 and 3). About 403.90 ha, 242.96 ha, 303.60 ha, 156.93 ha, 170.52 ha was total char lands in 1978, 1990, 2000, 2010 and 2018 respectively while total area of water surface was 1833.78 ha, 1571.32 ha, 1655.37 ha, 1390.51 ha and 1772.83 ha. From the fluctuation of sinuosity, island area and braided index indicate that the Dharla River has an impulsive nature. The comparison between sinuosity ratio and braiding index, demonstrates that the changing rate of braiding index (BI) is not more than sinuosity ratio (SR) and changes in channel dynamic specify the frequent temporal shifting (Figure 3).

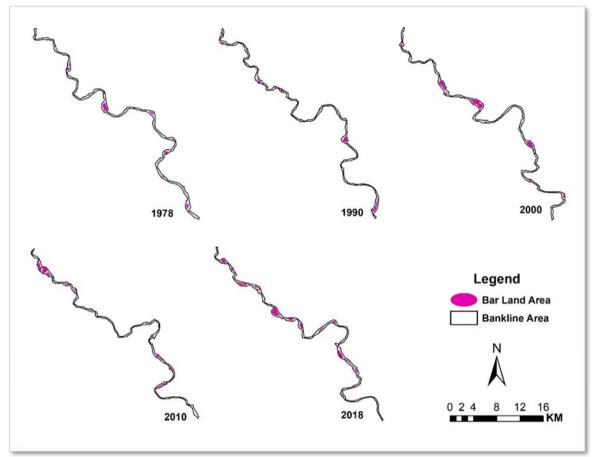


Figure 3: Total Surface Area and Total Bar Area of Dharla River (1978-2018)

IV. Conclusion

Rivers are one of the utmost benedictions for Bangladesh and its prosperity. But at present day most of the rivers and riverine ecosystems here are on the edge of the worsening due to anthropic and natural reasons, while transboundary rivers like Dharla river are not out of this condition. Dharla River is one of important monsoon dominated and severe flood prone rivers which carries out almost all the geomorphic work of erosion, transportation, and deposition during summer monsoon season. Proper channelization and restoration and management of rivers, watershed as well are crucial for improving our river systems. For this reason, sinuosity ratio and braiding analysis is necessary to understand the topographical and hydrological characteristics, channel pattern as straight, meandering, braided, anabranching or anastomosing, erosion-accretion condition, river instability etc. of a particular river basin. To develop an effective watershed management plan and predicting future changes of river, sinuosity, and braiding Indexes both can provide a sound basis.

References

- [1]. Winkley BR, Lesleighter EJ and Cooney JR. Instability problems of the Arial Khan River, Bangladesh. The Variability of Large Alluvial Rivers. Schumm, S.A. and B.R. Winkley (Eds.), ASCE Press, New York.1994; 269-284
- [2]. Panniza M. Environmental Geomorphology. Elsevier. Amsterdam. 1996.
- [3]. Eaton BC, Miller RG, Davidson S. Channel patterns: Braided, anabranching and single-thread. Geomorphology. 2010; 120: 353-364

- [4]. Rozo MG, Nogueira ACR and Castro CS. remote sensing-based analysis of the plan-form changes in the upper Amazon River over the period 1986-2006. J.S. Am. Earth Sci. 2014; 51:28-44
- [5]. Sinha R, Ghosh S. Understanding dynamics of large rivers aided by satellite remote sensing: a case study from lower Ganga plains. India. Geocarto Int. 2012; 27 (3): 207–219
- [6]. Heitmuller FT. Channel adjustments to historical disturbances along the lower Brazos and Sabine rivers, south-central USA. Geomorphology. 2014; 204: 382–398
- [7]. Yang X, Damen MCJ and Zuidam RA. Satellite remote sensing and GIS for the analysis of channel migration changes in the active Yellow River delta, China. JAG. 1999; 1(2): 146–157
- [8]. Winterbottom SJ. medium and short-term channel planform changes on the rivers Tay and Tummel. Scotland. Geomorphology. 2000; 34: 195-208
- [9]. Petts GE and Gurnell AM. Dams and geomorphology: research progress and future directions. Geomorphology.2005; 71:27-47
- [10]. Li L, Lu X and Chen Z. River channel change during the last 50 years in the middle Yangtze River, the Jianli reach. Geomorphology. 2007; 85: 185–196
- [11]. Yao Z, Ta, W, Jia X and Xiao J. Bank erosion and accretion along the Ningxia-Inner Mongolia reaches of the Yellow river from 1958 and 2008. Geomorphology. 2011; 127: 99–106
- [12]. Ramos J and Garcia J. Spatial-temporal fluvial morphology analysis in the Quelite river: its' impact on communication systems. J. Hydrol. 2012; 412-413: 269–278
- [13]. Gupta N, Atkinson PM and Carling PA. Decadal length changes in the fluvial planform of the river Ganga: bringing a mega-river to life with Landsat archives. Remote Sens. Lett. 2013; 4(1): 1–9
- [14]. Midha N and Mathur PK. Channel characteristics and planform dynamics in the Indian Terai, Sharda River. Environ. Manag. 2014. 53: 120–134
- [15]. Mohamad N, Khanan M F A, Musliman IA, Kadir W H W, Ahmad A, Rahman M Z A, Jamal M H, Zabidi M, Suaib N M and Zain R M. Spatio-temporal analysis of river morphological changes and erosion detection using very high-resolution satellite image. IOP Conference Series: Earth and Environmental Science. 2018; 169 (9th IGRSM International Conference and Exhibition on Geospatial & Remote Sensing (IGRSM 2018)), Kuala Lumpur, Malaysia.
- [16]. Wang FC. The dynamics of a river-bay-delta system. Journal of Geophysical Research: Oceans. 1984; 89 (5): 8054-8060
- [17]. Hickin EJ and Nanson GC. Lateral migration rates of river bends. J. Hydraul. Eng. Am. Soc. Civil. Eng. 1984. 110 (11): 1557–1567
- [18]. Lazarus ED and Constantine JA. Generic theory for channel sinuosity. Proc Natl Acad Sci USA. 2013;110: 8447-8452
- [19]. Baker VR. Sinuous river. PNAS.2013; 110(21): 8321-8322
- [20]. Ezizshi AC. An Appraisals of the Existing Descriptive Measures of River Channel Patterns. Journal of Environmental Sciences. 1999; 3(2): 253 – 257
- [21]. Friedkin JF. A laboratory study of the meandering of alluvial rivers: Vicksburg, Miss. U.S. Waterways Expt. Sta. 1945; 40.
- [22]. Leopold LB and Wolman MG. River Channel Patterns: braided, meandering and straight. Geological survey professional paper. 1957; 2and 2-B: 39-85
- [23]. Brice JC. Channel Pattern and Terraces of the Loup River in Nebraska. US Government Printing Office: Washington. DC. USA. 1964.
- [24]. Schumm SA. Sinuosity of alluvial rivers on the Great Plains. Geol. Society Am. Bull. 1963; 74(9): 1089-1100
- [25]. Mueller JR. An Introduction to the Hydraulic and Topographic Sinuosity Indexes. Annals of the Association of American Geographers. 1968; 58(2): 371-385
- [26]. Prasad N. Some Aspects of Meandering Streams of the Barakar Basin and Their Sinuosity Indexes. In Perspectives in Geomorphology. (4): Essay on Indian geomorphology (ed. HS Sharma). Concept Publishing Company. New Delhi. 1982; 93-102
- [27]. Friend PF and Sinha R. Braiding and meandering parameters. Geol. Soc. Lond. Spec. Publ. 1993; 75: 105–111
- [28]. Knighton, 1998 Kington D. Fluvial Forms and Processes: A New Perspective; Routledge: Abingdon. UK. 2014.
- [29]. Morisawa M. River Forms and Process. Longman, London. 1985.
- [30]. Rust BR. Depositional models for braided alluvium. CSPG Spec. Publ. 1978; 5: 605–626
- [31]. Germanoski D and Schumm SA. Changes in Braided River Morphology Resulting from Aggradation and Degradation. The Journal of Geology. 1993; 101(4): 451-466
- [32]. Howard AD, Keetch ME and Vincent CL. Topological and geometrical properties of braided streams. Water Resour. Res. 1970; 6(6):1674–1688
- [33]. Hong LB and Davies TRH. A study of stream braiding, Geol. Soc. Am. Bull. 1979; 90: 1839-1859.
- [34]. Mosley PM. Semi-determinate hydraulic geometry of river channels, South Island, New Zealand. Earth Surf. Processes Landforms. 1981; 6:127–137
- [35]. Alam MS and Hoque N. Channel pattern and sedimentation style in the Meghna river, Bangladesh: An example of a large-scale anastomosing fluvial system. Journal of remote sensing and environment. 1998; 2.
- [36]. Sarker MH, Huque I and Alam M. Rivers, chars and char dwellers of Bangladesh. International Journal of River Basin Management. 2003; 1(1): 61–80
- [37]. Bhakal L, Dubey B and Sarma AK. Estimation of bank erosion in the river Brahmaputra near Agyathuri by Using Geographic Information System. J. Ind. Soc. Remote Sens. 2005; 33 (1): 81–84
- [38]. Islam MT. Bank Erosion and Movement of River Channel: A Study of Padma and Jamuna Rivers in Bangladesh Using Remote Sensing and GIS. Masters of Science Thesis in Geoinformatics. Division of Geoinformatics. Royal Institute of Technology (KTH). Stockholm, Sweden. 2009.
- [39]. Yeasmin A. Changing trends of channel pattern of the Ganges-Padma River. International Journal of Geomatics and Geosciences. 2011; 2: 669–675
- [40]. Sarma JN and Acharjee S. A GIS based study on bank erosion by the river Brahmaputra around Kaziranga National Park, Assam, India. Earth Syst. Dyn. Discuss. 2012. 3: 1085–1106
- [41]. Chakraborty S and Datta K. Causes and consequences of channel changes-a spatio-temporal analysis using remote sensing and GIS-Jaldhaka-Diana River System (Lower Course), Jalpaiguri (Duars), West Bengal, India. J. Geogr. Nat. Disasters. 2013; 3 (1): 1–13
- [42]. Mitra A and Zaman S. Basics of Marine and Estuarine Ecology. Springer. India. 2016.
- [43]. Pati JK, Jyoti L, Prakash K and Bhusan R. Spatio-temporal shift of western bank of the Ganga River, Allahabad city and its implications. J Indian Soc Remote Sens. 2008;36(3):289–297
- [44]. Das JD and Saraf AK. Remote sensing in the mapping of the Brahmaputra/Jamuna River channel patterns and its relation to various landforms and tectonic environment. Int. J. Rem. Sens. 2007; 28: 3619–3631
- [45]. Das TK, Haldar SK, Gupta ID and Sen Sayanti. River Bank Erosion Induced Human Displacement and Its Consequences. Living Rev. Landscape Res. 2014. 8 (3): 1-35

- [46]. Roy SK and Sarker SC. Integration of Remote Sensing Data and GIS Tools for Accurate Mapping of Flooded Area of Kurigram, Bangladesh. Journal of Geographic Information System.2016; 8: 184-192
- [47]. Bose I and Navera UK. Flood Maps and Bank Shifting of Dharla River in Bangladesh. Journal of Geoscience and Environment Protection. 2017; 5: 109-122
- [48]. Parven A and Hasan MS. Trans-boundary water conflicts between Bangladesh and India: Water Governance Practice for Conflict Resolution. Int. J. Agril. Res. Innov. and Tech. 2018; 8 (1): 79-84
- [49]. Billah MM. Mapping and monitoring erosion-accretion in an alluvial river using satellite imagery-the river bank changes of the Padma River in Bangladesh. Questions Geographicae. 2018; 37(3): 89-95
- [50]. Sood A and Mathukumalli BKP. Managing international river basins: reviewing India–Bangladesh trans-boundary water issues. Int. J. River Basin Manage. 2011; 9 (1): 43-52
- [51]. Islam S. Bangladesh-India Water Sharing Disputes: Possible Policy Responses. J. Bangladesh Stud. 2012;14 (1): 38-49
- [52]. Chowdhury MH. Dharla River. In: Islam, S., Jamal, A. A. (Eds.), Banglapedia: National Encyclopedia of Bangladesh (Second ed.), Asiatic Society of Bangladesh.
- [53]. Rashid H. Geography of Bangladesh. The University Press Limited. Dhaka, Bangladesh. The University Press Limited. 1991.
- [54]. Khokon LH. 64 Jela Bhraman. Anindya Prokash, Dhaka. 2007; 14-15
- [55]. Earth Explorer (http://earthexplorer.usgs.gov/). Department of the Interior U.S. Geological Survey. 2015.
- [56]. Ayman AA and Ahmed F. Meandering and bank erosion of the river Nile and its environmental impact on the area between Sohag and El-Minia. Egypt. Arab. J. Geosci. 2009; 4(1):1-11
- [57]. Leopold LB and Wolman MG. River meanders. Geol. Soc. Am. Bull. 1960; 71: 769-793
- [58]. Yeasmin A and Islam MN. Changing trends of channel pattern of the Ganges Padma River. Int. J. Geomat. Geosci. 2011; 2: 669-675
- [59]. Bridge JS. Rivers and floodplains: Forms, process and sedimentary record. Blackwell Publishing. 2003.

Al Mamun, Mohoua Sobnam. "Dynamics of Dharla River in Bangladesh Relation to Sinuosity and Braiding: GIS-RS Based Spatial Investigation." *IOSR Journal of Applied Geology and Geophysics (IOSR-JAGG)*, 9(4), (2021): pp 50-56.
